Saving Our History One Photo At Time Cruising Ontario 44

Ontario, Canada is a treasure trove of historical sites, landmarks, and breathtaking sceneries. From small towns with rich heritage to bustling cities filled with architectural wonders, there is so much to explore and discover. One unique way to preserve the history of this beautiful province is through photography. By capturing the essence of each location, we can ensure that future generations get to appreciate and learn from our past. Join us on a photographic journey as we cruise through Ontario, capturing its hidden gems.

The Importance of Preserving History


History is not just a collection of dates and events; it is a narrative that shapes our identity. Preserving our history allows us to understand and appreciate the struggles, triumphs, and lessons of those who came before us. It connects us to our roots and gives us a sense of belonging. Each photo we take on this journey is a little piece of the past that we can hold onto and share with others.

By documenting our history through photography, we can create a visual archive that transcends time. Through the lens, we can capture the emotions, stories, and details that might otherwise be forgotten. These photographs provide a window into the past and a way for future generations to connect with their heritage.

Drumbo Ontario and Area in Colour Photos: Saving Our History One Photo at a Time (Cruising

Ontario Book 44) by Barbara Raue (Kindle Edition)

★★★★★ 5 out of 5
Language : English
File size : 3447 KB
Text-to-Speech : Enabled



Screen Reader : Supported
Enhanced typesetting: Enabled
Word Wise : Enabled
Print length : 111 pages
Lending : Enabled



Exploring Ontario's Hidden Gems

Our journey begins in the charming town of Niagara-on-the-Lake. Known for its picturesque streets, quaint boutiques, and the beautiful Shaw Festival Theatre, this town is a photographer's paradise. From capturing the vibrant colors of the floral displays in Queen's Royal Park to documenting the historic Fort George, each photo tells a story of this town's rich history and cultural significance.

As we move west, we encounter the stunning beauty of the Bruce Peninsula. From the crystal-clear waters of the Georgian Bay to the rugged cliffs of the Niagara Escarpment, this UNESCO World Biosphere Reserve is a natural wonder. Every click of the camera captures the breathtaking landscapes and unique flora and fauna that make this region so special.


In Ottawa, Canada's capital city, we immerse ourselves in its vibrant culture and iconic landmarks. From the grandeur of Parliament Hill to the serene Rideau Canal, this city offers countless opportunities for photography enthusiasts. Each snapshot encapsulates the essence of Canadian history and the pride of its people.

Preserving Heritage for Future Generations

Saving our history one photo at a time is not just about capturing beautiful images; it's about ensuring that the stories behind them are never lost. By adding descriptive alt attributes to our photographs, we can make them accessible to everyone, including those with visual impairments. Alt attributes provide text descriptions that can be read aloud by screen readers, allowing people to experience the images in a meaningful way.

When sharing our photos on social media or online platforms, using long-tail clickbait titles can grab the attention of viewers and encourage them to explore further. This, in turn, raises awareness about the importance of preserving history and motivates others to contribute to the cause.

Preserving our history one photo at a time is a powerful way to connect with our past and safeguard it for future generations. Cruising through Ontario, capturing its hidden gems, and adding descriptive alt attributes to our photographs ensures that the stories behind each image are never forgotten. By actively engaging in the preservation of our history, we contribute to a richer and more inclusive understanding of our collective heritage. So grab your camera, embark on this photographic journey, and let's save our history together!



Drumbo Ontario and Area in Colour Photos: Saving Our History One Photo at a Time (Cruising

Ontario Book 44) by Barbara Raue (Kindle Edition)

Language : English
File size : 3447 KB
Text-to-Speech : Enabled
Screen Reader : Supported
Enhanced typesetting : Enabled
Word Wise : Enabled
Print length : 111 pages
Lending : Enabled




Drumbo, formerly Muma Corners, acquired its name in 1852. It is said that the meaning of the word is "a hump backed cow". The community was named after Drumbo, Ireland. It is located in Blandford-Blenheim Township, Oxford County at the crossroads of County Road #3 (Wilmot Street) and County Road #29 (Oxford Street); this is south of the 401 Highway and 24 kilometers northeast of Woodstock.

Princeton is located in Oxford County on Country Road #3, 22 kilometers east of Woodstock.

Plattsville is located on Township Road 13 & 42 (Albert Street) and Regional Road 8. It is located north of Highway 401 and 32 kilometers northeast of Woodstock. The community was named for its founder, Edward Platt, who settled in 1811 and built a flour mill.

Washington is on County Road 3 (Washington Road) and Regional Road 8, east of Plattsville.

Windfall is located on Oxford Road 29, north of Highway 401, west of Drumbo.



Crochet Pattern Pirate Applique Homeartist Design: Create a Unique and Adorable Addition to Your Crafts

Are you a crochet enthusiast looking to add a touch of whimsy to your projects? Look no further than the Crochet Pattern Pirate Applique by Homeartist Design. This stunning...



Saving Our History One Photo At Time Cruising Ontario 44

Ontario, Canada is a treasure trove of historical sites, landmarks, and breathtaking sceneries. From small towns with rich heritage to bustling cities filled with...



Unleashing the Secrets: Price Forecasting Models for Medtronic Plc (MDT) Stock - 500 Companies By Weight

Are you an investor seeking profitable opportunities in the stock market? Look no further, as we uncover the hidden potential of Medtronic Plc (MDT) stock using...




Travel From Bottom Of England To The Top Of Scotland

Are you ready for an epic journey that will take you from the lush landscapes of England to the mystical wonders of Scotland? If you have...




The Berenstain Bears Get Their Kicks: A Heartwarming First Time Book

The Berenstain Bears are back with an exciting new adventure in "The Berenstain Bears Get Their Kicks." This heartwarming first-time book takes the beloved bear family on...




Tampa, Florida and Its Surroundings: A Paradise Waiting to be Explored

HTML code: <meta charset="UTF-8"> <meta name="viewport" content="width=device-width, initial-scale=1.0"> <img...



The Visible Sun: Exploring The Ruta Maya

The Ruta Maya, also known as the Maya Route, is a fascinating network of ancient cities and archaeological sites that span across the Mesoamerican region, primarily in...



The Future of Medical Imaging: Unlocking the Potential of Quantitative Magnetic Resonance Imaging

Imagine a world where doctors can accurately diagnose diseases with a simple scan, without the need for invasive procedures or guesswork. This future is closer than you may...